

SITE / LOCATION + ZONING





ZONING MAP



VICINITY PLAN

SITE / COMMUNITY + CONTEXT





















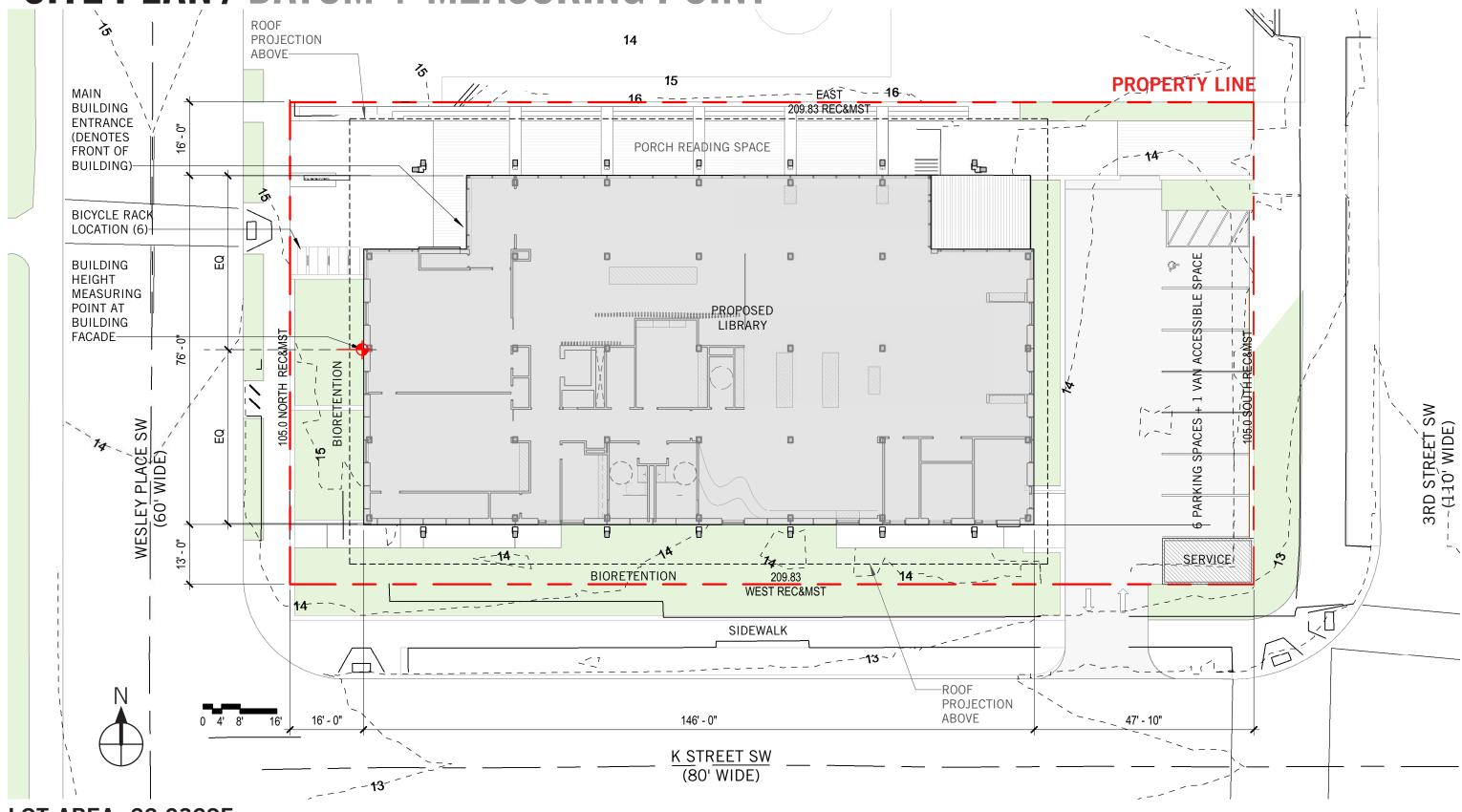
SITE / EXISTING BUILDING



PROJECT / TABULATIONS

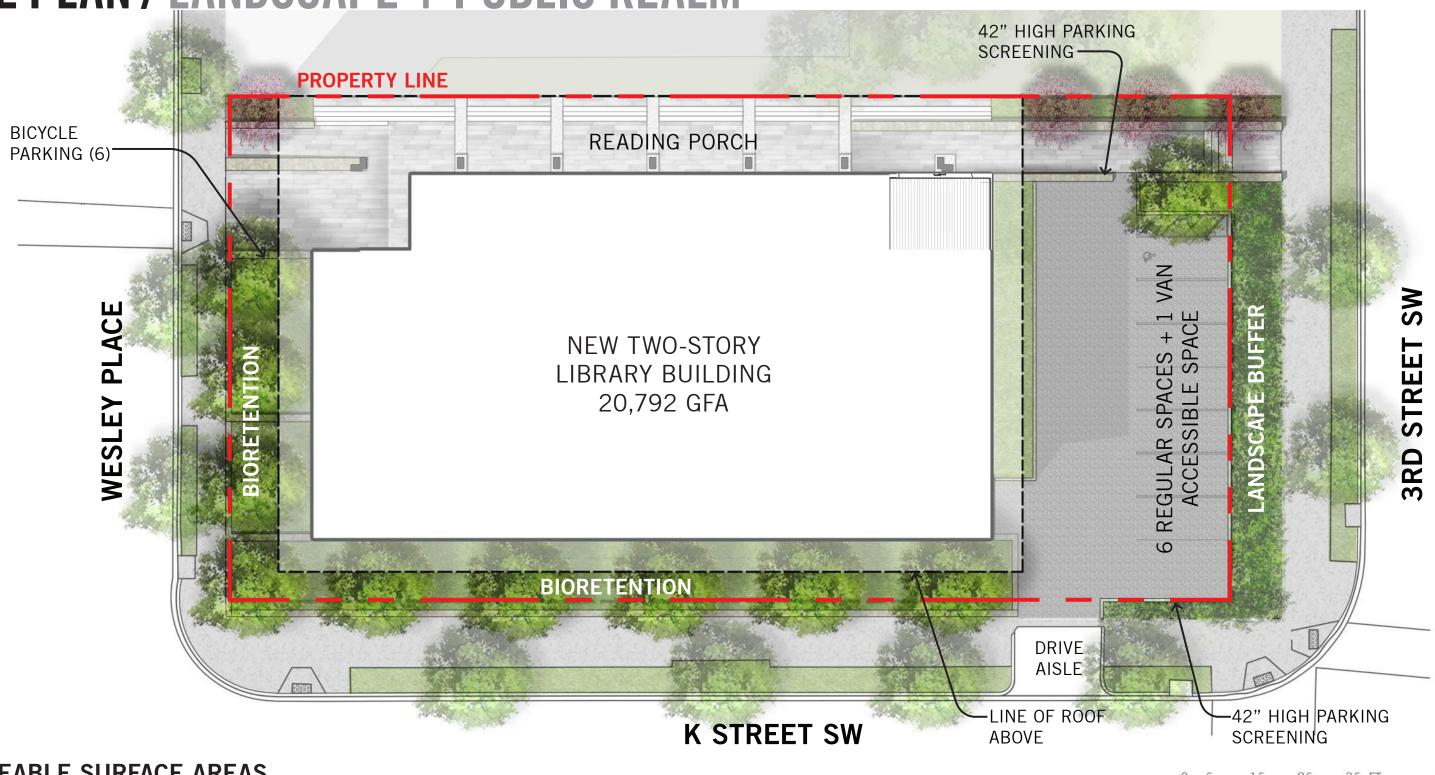
	REQUIRED	NEW PROPOSED
USE	LIBRARY	LIBRARY
CURRENT ZONING	R-3	R-3
SITE AREA		
Acres	0.506	0.506
Square Feet	22,032	22,032
BUILDING FOOTPRINT	8,813	10,400
LOT OCCUPANCY	40.0%	47.2% Special Exception (C1603.8)
FAR	N/A	N/A
GFA	N/A	20,792 SF
ARD SETBACKS		
Front	None	N/A
Rear	20'	47'-10"
Side	None	N/A
BUILDING HEIGHT	40'	38'-7"
PARKING	9 spaces	7 spaces Special Exception (C-703)
PERVIOUS SURFACE	30.0%	30.0%
LOADING	None	None
BICYCLE PARKING	3 Long term, 6 Short term	2 Long term, 6 Short term Special Exception (C-807)

SITE PLAN / DATUM + MEASURING POINT



LOT AREA; 22,032SF

SITE PLAN / LANDSCAPE + PUBLIC REALM



PERMEABLE SURFACE AREAS

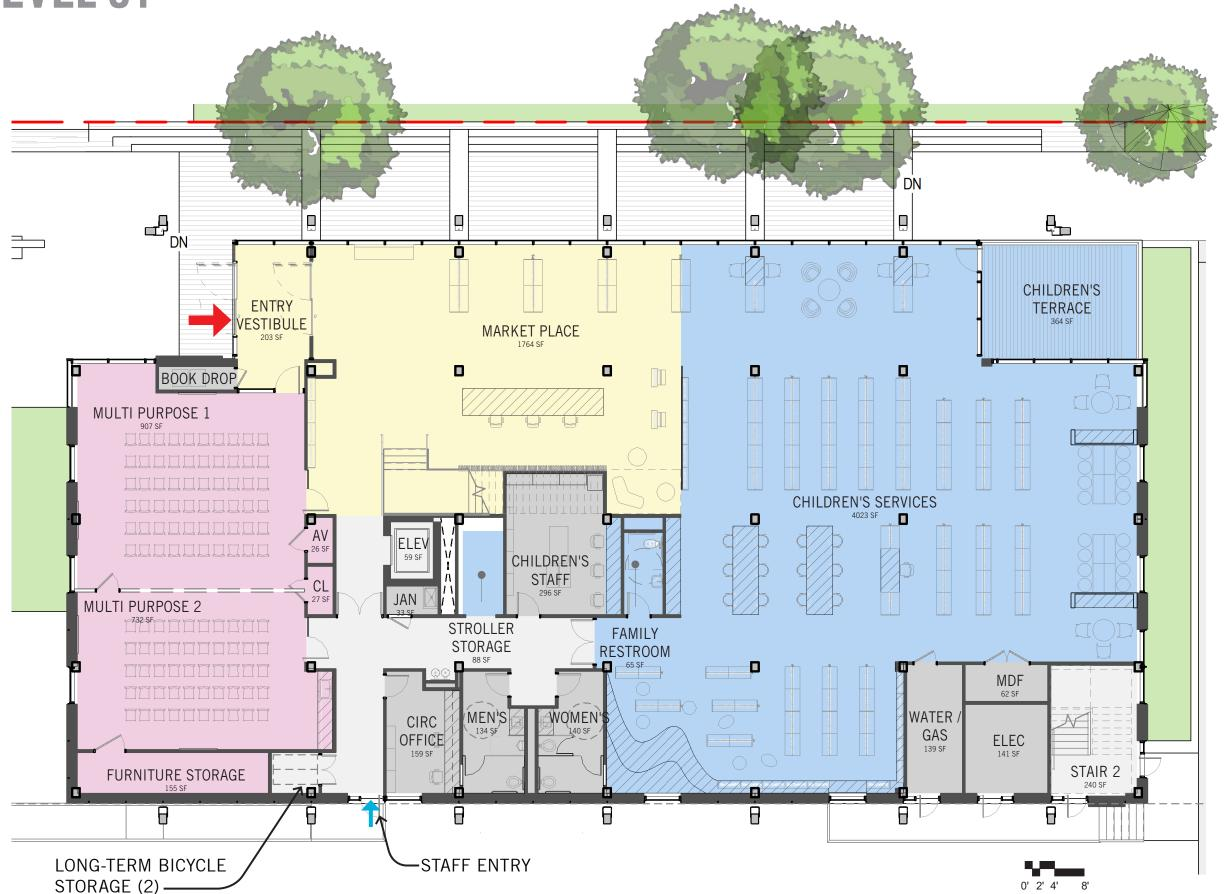
• GREEN ROOF AREA: 3,300SF

• BIORETENTION AND PLANTED AREA: 3,380 SF

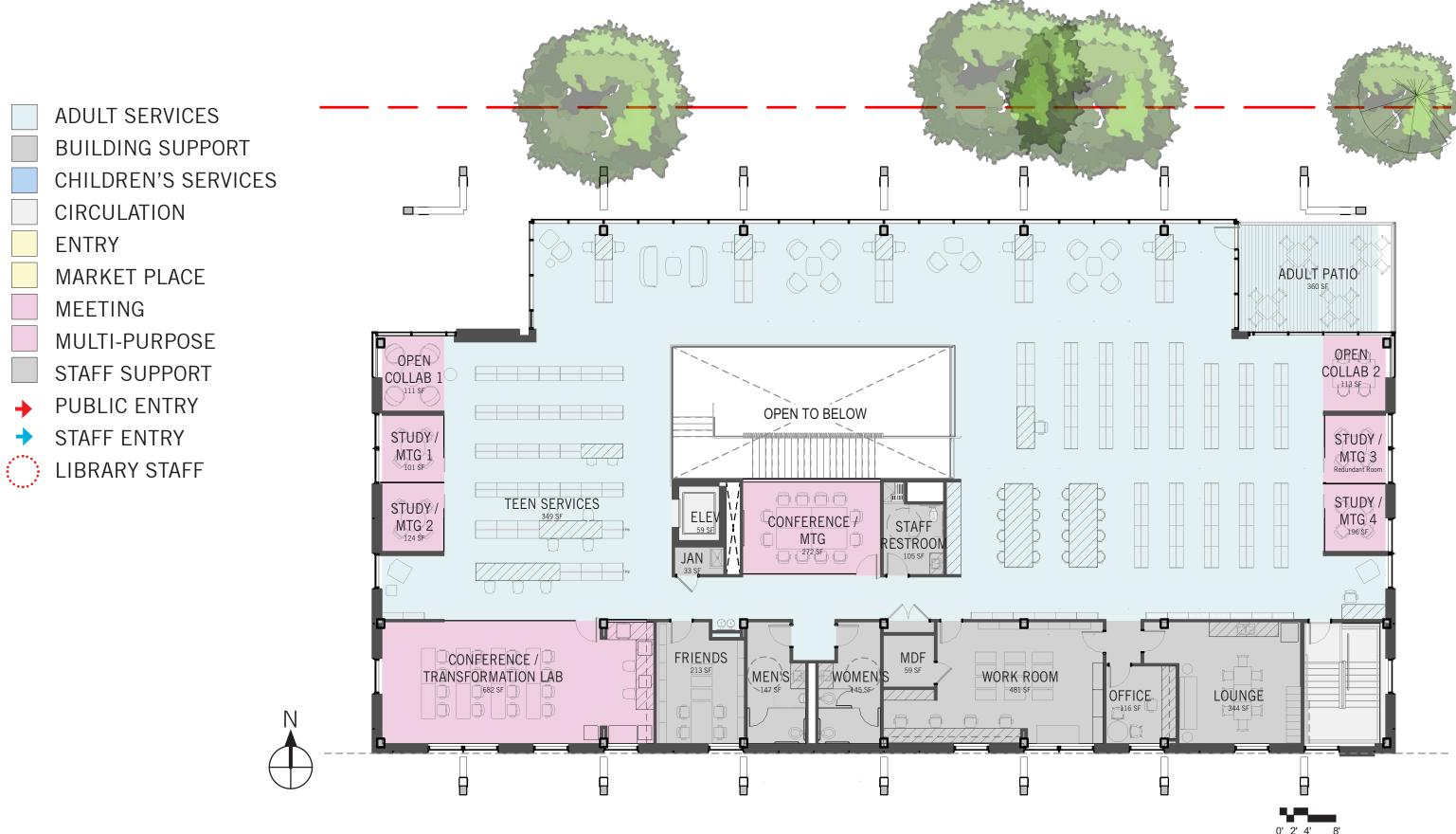


FLOOR PLAN / LEVEL 01

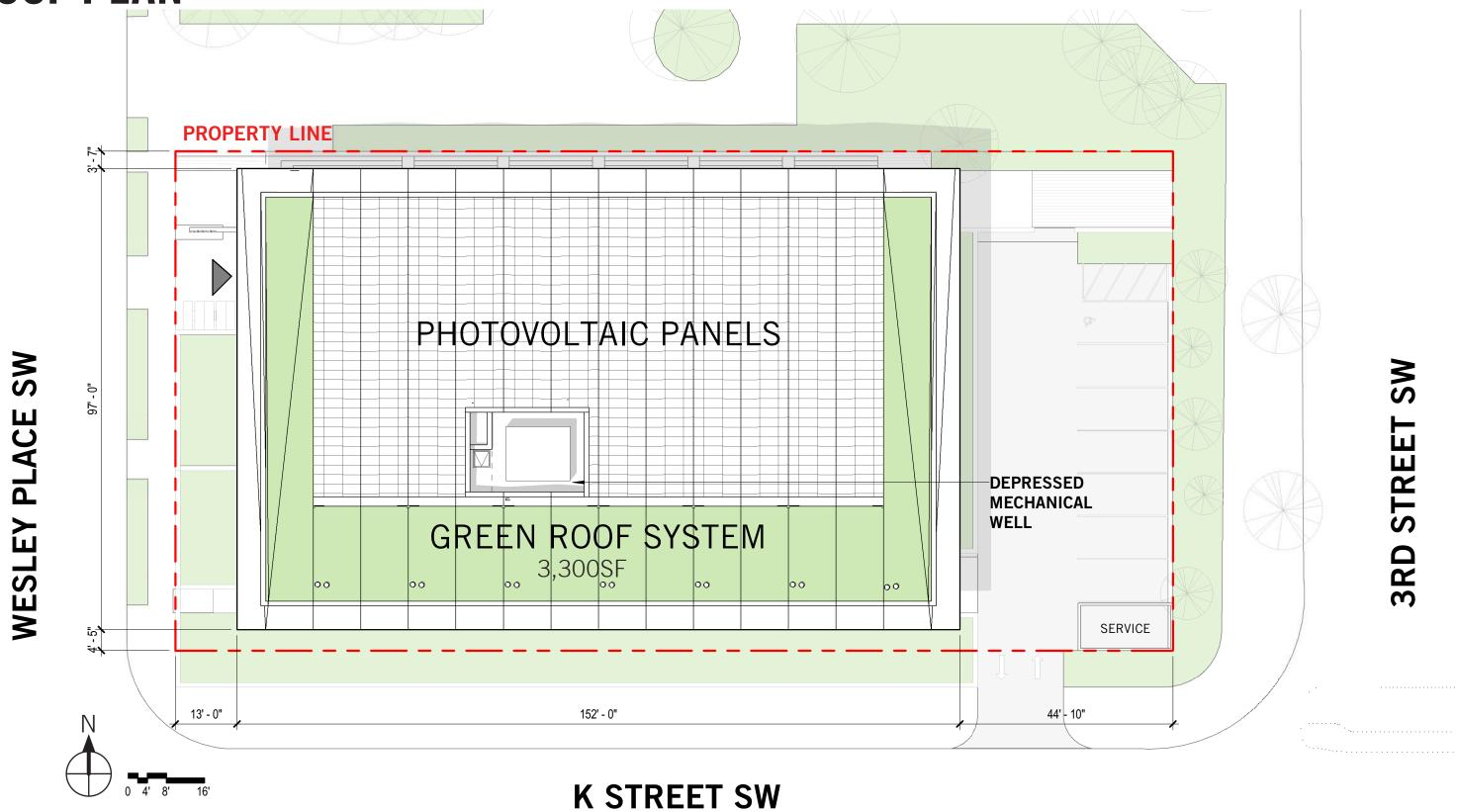
- **ADULT SERVICES BUILDING SUPPORT** CHILDREN'S SERVICES
- **CIRCULATION**
- **ENTRY**
- MARKET PLACE
- **MEETING**
- MULTI-PURPOSE
 - STAFF SUPPORT
- **PUBLIC ENTRY**
- STAFF ENTRY
- LIBRARY STAFF



FLOOR PLAN / LEVEL 02




ROOF PLAN



BUILDING DESIGN / ENTRY VIEW, NW (NIGHT)



BUILDING DESIGN / FROM PARK, NE



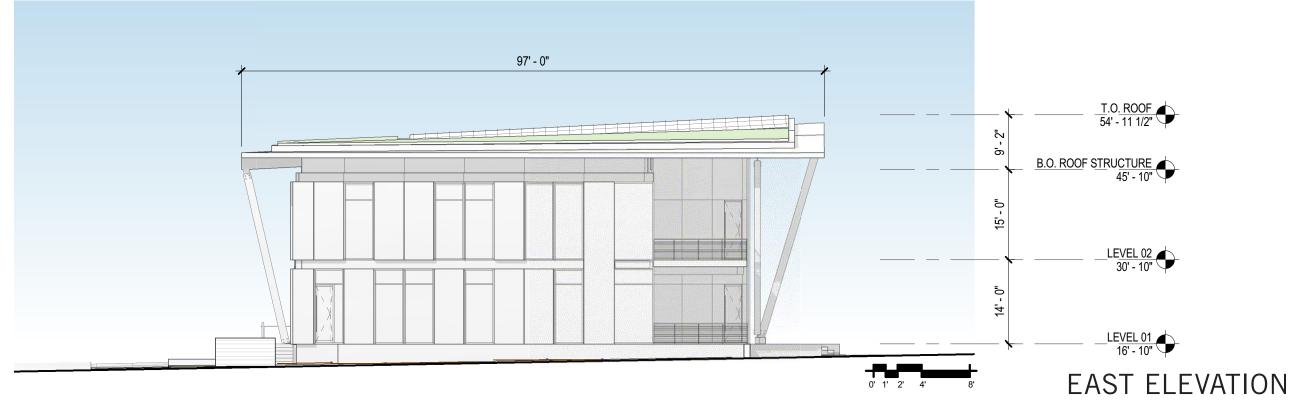
BUILDING DESIGN / ENTRY AERIAL NW

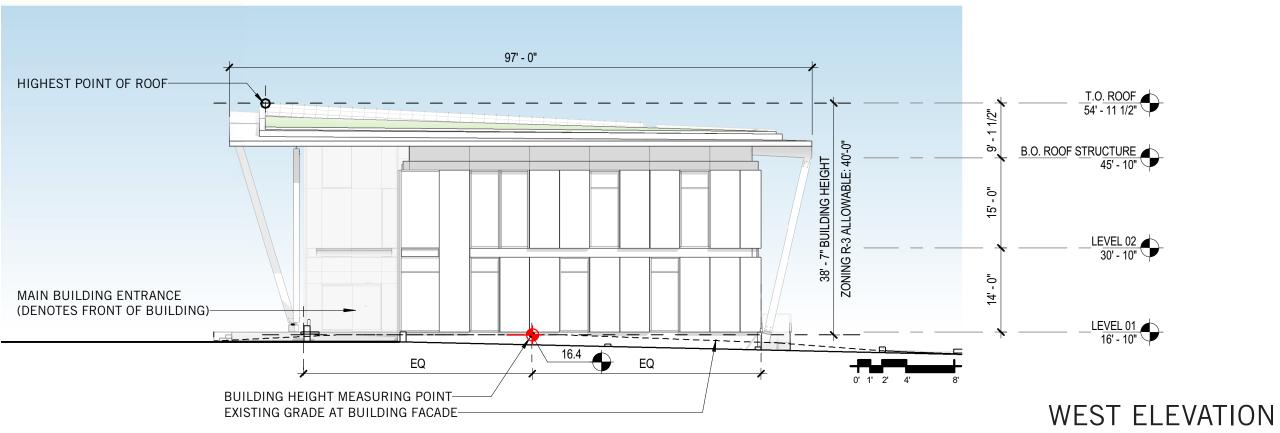


BUILDING DESIGN / AERIAL, SW



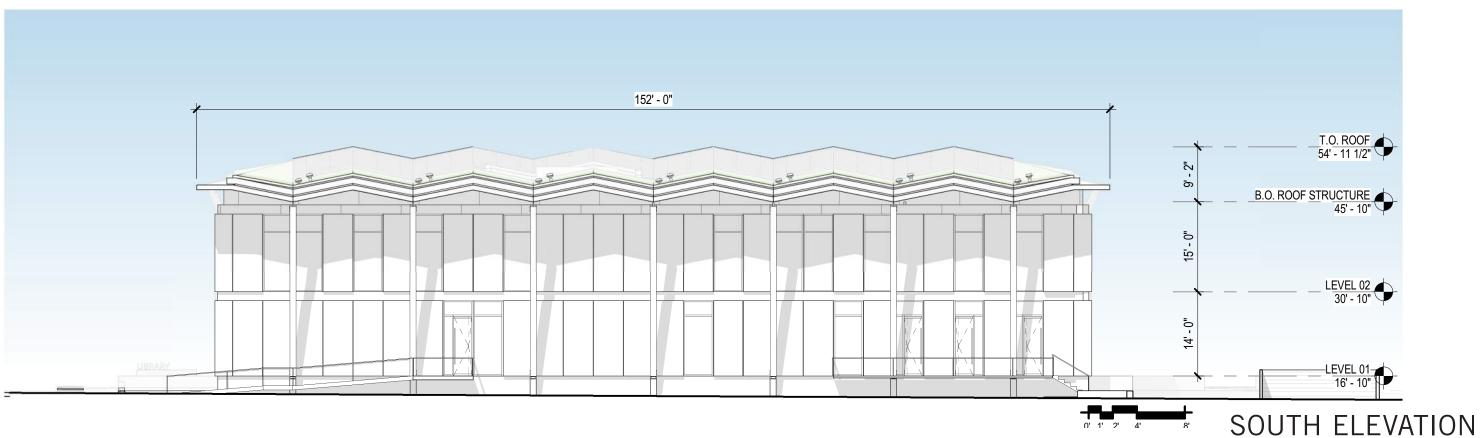
BUILDING DESIGN / ELEVATIONS





BUILDING DESIGN / ELEVATIONS





BUILDING DESIGN / CROSS SECTION

